

MRHS Maverick Marching Band 20th Year Anniversary March-a-thon Saturday, Aug 19, 2023: 8am – 11am

This is a tentative schedule. All times are subject to change due to potential delays with logistics that can arise from an event of this size (we will have between 170-200 students and volunteers).

See following pages in this document for routes/maps of our parade (or click on this Google Map).

Start	End	Location	Distance	Estimated Walk	Cool Down/travel to
				time	next location
7:45		Set up at Franz Elementary			
7.73		Set up at I failz Elementary			
8:00	8:40	Franz to Stephen area	1 mile	21 min	20/10 min
8:50	9:30	McRoberts	1 mile	16 min	20/10 min
9:40	10:10	Golbow	1 mile	15 min	20/10 min
10:20	11:00	Winborn Elementary	1 mile	20 min	20/10 min
11:10		Return to MRHS for Lunch			

Thank you to the following groups for your support of our event:

- Katy ISD Police Department (leading and tailing our parade to keep us safe
- Harris County ESD 48 (following to help with any medical assistance and cooling us down at the end)
- Chick-fil-A (providing us lunch)
- Our MRHS Band Booster volunteers
- The Community at large for all of your donations to help our Band Program thrive.

Franz and Stephen's area Walk 1 mi, 21 minutes

Start at Franz Elementary Parking lot: 2751 N Westgreen Blvd

0.523 mi, 10 minutes Turn left onto Raintree Village Dr

Destination will be on the left

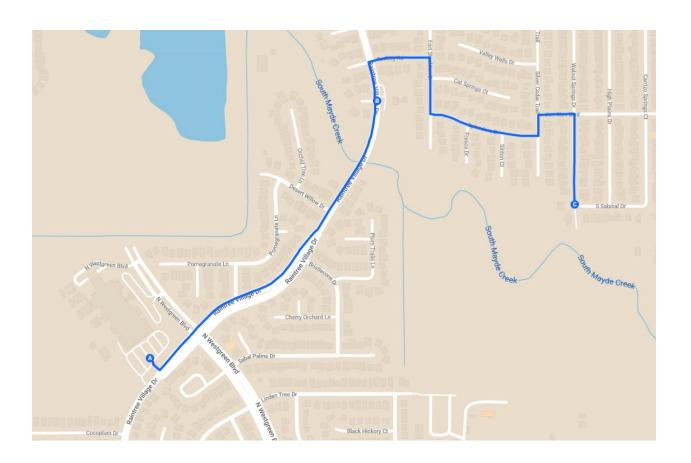
Slight left to stay on S Sabinal Dr Destination will be on the right

Stop at Raintree Village Community Pool: 2850 Raintree Village Dr

0.574 mi, 11 minutes

Head north on Raintree Village Dr toward Redbay Rd
Turn right onto Redbay Rd
Turn right onto Fort Stockton Dr
Turn left onto Splendora Dr
Turn left onto Silver Cedar Trail
Turn right onto Sun Glen Blvd
Turn right onto Walnut Springs
Continue onto S Sabinal

End at Sundown Glen HOA Park: 2907 Walnut Springs Dr

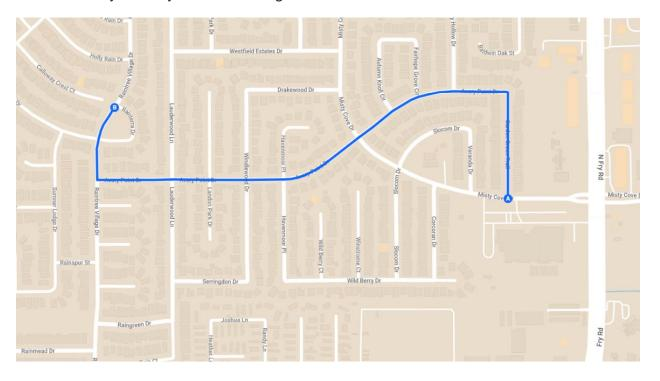


McRoberts Elementary Walk 1 mi, 16 minutes

Start at McRoberts Elementary: 3535 N Fry Rd

Head north on Garden Green Trail toward Avery Point Dr Garden Green Trail turns left and becomes Avery Point Dr Turn right onto Raintree Village Dr

End at Grassy area by Raintree Village Dr & Rainterra Dr



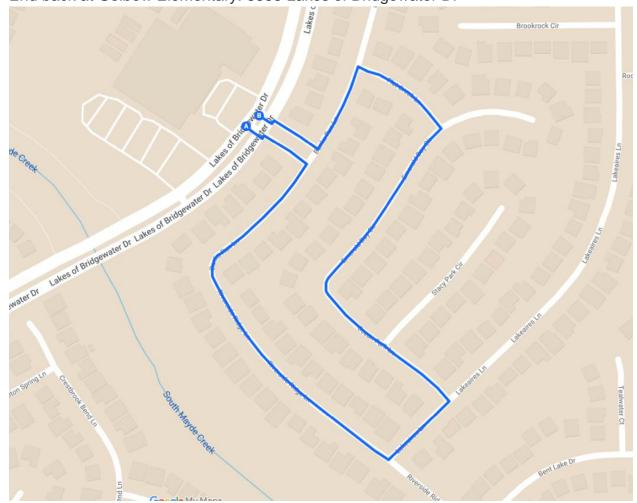
Golbow

Walk 1 mi, 14 minutes

Start at Golbow Elementary: 3535 Lakes of Bridgewater Dr

Head southeast on Westrock Dr toward Lakes of Bridgewater Dr Turn right onto Banks Run Ln
Continue onto Riverside Ridge Ln
Turn left onto Lakeaires Ln
Turn left onto Ocean Park Ln
Continue onto Emerald Bay Cir
Turn left onto Flat Creek Ln
Turn left onto Banks Run Ln
Turn right onto Westrock Dr
Destination will be on the left

End back at Golbow Elementary: 3535 Lakes of Bridgewater Dr



Winborn Walk 1 mi, 20 minutes

Start at Winborn Elementary: 22514 Prince George St

0.321 mi, 6 minutes Head east toward Prince George St

Turn right onto Prince George St

Turn right onto Hoyt Ln

Stop at Williamsburg Settlement Clubhouse: 1602 Hoyt Ln

0.735 mi, 14 minutes

Head south on Hoyt Ln toward N Rebecca Burwell Ln Turn right onto Bucktrout Ln Turn right onto Calveryman Ln Turn left onto Prince George St Turn left

End back at Winborn Elementary: 22555 Prince George St

